Mumbles Conservation Area

Character Appraisal and Management Plan

February 2021





CONTENTS

Summary of the Conservation Area Character Appraisal & Management Plan

1.0 Introduction

Background Planning Policy Framework

2.0 Location and Setting

Location and Context
Landscape and Seascape Setting

3.0 Historic Development

Origins and Historic Development of the Settlement Archaeological Significance

4.0 Conservation Area Boundary

Amendments to Original Boundary

5.0 Character Areas

Identification of Character Areas

Seafront Character Area Newton Road Character Area Terraces Character Area Overland Road Character Area Village Lane Character Area Castle Character Area Hillsides Open Space

Key Heritage and Townscape Qualities

6.0 Identification of Conservation Issues

General Conditions (SWOT Analysis)
Positive Assets
Negative Issues

7.0 Management Plan

Conservation Area Development Policy and Design Principles Guidance for Reuse and Enhancement of Existing Buildings Article 4 Directions Guidance for External Repair and Alteration Work Guidance for New Development within Heritage Areas Management framework for the Public Realm Specific Guidance

Local listing in the Conservation Area Conservation Design Guidance

Planning Control Measures

Article 4 Directions and Permitted Development Mechanisms for Monitoring Change

Community Involvement

Community Consultation and Engagement Education and Training Action Plan Summary

SUMMARY OF THE CONSERVATION AREA CHARACTER APPRAISAL & MANAGEMENT PLAN

The aim of this Character Appraisal and Management Plan is to assist the Council to ensure the protection and enhancement of the built heritage of Mumbles Conservation Area, while enabling the residents, businesses, public and stakeholders to recognise both the benefits of living, working and visiting the Conservation Area, and their role in looking after the area.

The current Mumbles Conservation Area includes most of the seafront areas below the high escarpment of wooded limestone cliffs, the original village streets climbing the slopes, and the wooded backdrop to the attractive coastal settlement. This Appraisal expands the Conservation Area northwards to include the Newton Road shopping area, the grid of Victorian terrace houses and Oystermouth Castle and its grounds.

The history of Mumbles predates the Norman Castle, the growth of the oyster trade, the arrival of the first regular passenger train service in the world and its development as a tourist resort. Today the area has retained many of these past qualities and can benefit from the protection and regeneration of the heritage potential.

Distinctive Character Areas have been identified within the expanded Mumbles Conservation Area, each with a valuable heritage townscape that needs to be protected and enhanced. Some damage to these areas has occurred through unsympathetic new developments and inappropriate replacement materials heritage buildings. Although these unfortunate changes have had a detrimental impact on some of the townscapes, there are still significant and important areas of heritage quality that are worthy of retention to enhance the village character.

Management and enhancement proposals have been suggested to include; policy guidance and design principles, management and control recommendations, identification of potential historic assets of local importance, design guidance, recommendations for a potential Article 4 Direction for the Conservation Area, and the involvement of the community.

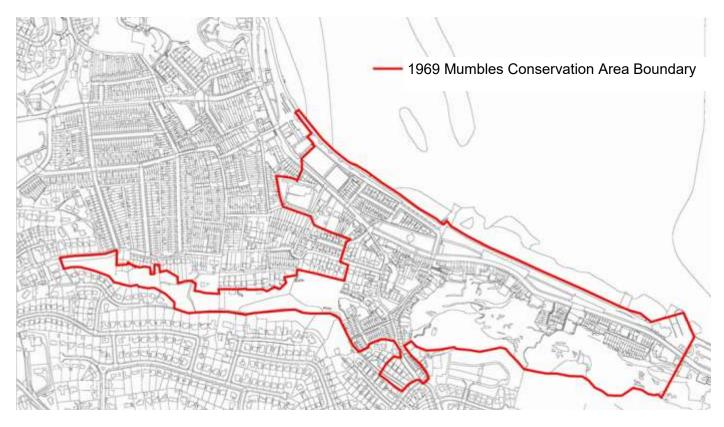


1.0 INTRODUCTION

Background

- 1.1 Conservation Areas were introduced by the Civic Amenities Act 1967 and are defined as, "Areas of special architectural or historic interest the character and appearance of which it is desirable to preserve or enhance".
- 1.1.2 Conservation Area designation is more dependent on the overall quality and interest of an area, rather than individual buildings, although it is common for such areas to contain a number of Listed Buildings.
- 1.1.3 Conservation Areas are designated by the Local Planning Authority under section 69 of the Planning (Listed Buildings and Conservation Areas) Act 1990. The principal considerations are the architectural or historic interest, the character or appearance of which it is desirable to preserve or enhance. Planning consent must be gained for certain types of development within Conservation Areas which are elsewhere classified as 'permitted development', such as various types of cladding, dormer windows, satellite dishes and radio masts/antennae.


- 1.1.4 The demolition of any structure over 115 cubic metres requires Conservation Area Consent and the proposed demolition of any unlisted buildings considered to have a 'positive' impact upon the Conservation Area will be resisted. Designation also brings controls over works to trees.
- 1.1.5 Planning Authorities are able to publish proposals for the preservation and enhancement of Conservation Areas that include character appraisals and strategies for the future. Residents must be consulted over the designation of areas and the definition of their boundaries, and proposals for the management of a Conservation Area should be submitted to a public meeting, in connection with wider consultation.
- 1.1.6 The Mumbles Conservation Area was first designated in 1969 and the boundary remained unchanged for 50 years. This Conservation Area Character Appraisal and Management Plan has revised the original boundary to take account of the historic value and interest of additional areas that an up to date assessment has identified have clear potential for conservation. These areas are detailed in Section 4 of this document.



Planning Policy Framework

1.2 Section 6 of Technical Advice Note (TAN) 24: The Historic Environment stresses the duty on local planning authorities to review their Conservation Areas from 'time to time' and to decide whether they need to designate further areas.

1.2.1 TAN 24 stresses quality of place as the 'prime consideration' in identifying Conservation Areas and explains that this depends on much more than individual buildings, It implies that an holistic approach is taken to the analysis of character and the significance of townscape features.



1.2.2 Technical Advice Note (TAN) 12:Design (2016) is also relevant in that it offers advice on the promotion of good design in the historic environment and in areas of special character. It identifies a number of factors that should be considered in context appraisals which are amongst those that a character appraisal of a Conservation Area should take into account (paragraph 5.6.2).

May 2017

1.2.3 Advice on the appraisal of Conservation Areas and on designation and management issues has been published by Historic England (Conservation Area Designation, Appraisal and Management, February 2016).

1.2.4 The Swansea LDP 2010-25, provides the statutory local policy framework against which all planning applications within the County must be determined. The Mumbles Conservation Area Character Appraisal and Management Plan provides supplementary planning guidance (SPG) that augments and supports policies set out within the LDP. The SPG will be taken into account as a material consideration in the determination of planning applications submitted to the Local Planning Authority.

1.2.5 The LDP contains the Authority's general policy for the management of Conservation Areas. Policy HC 2: Preservation or Enhancement of Buildings and Features:

'Development within or adjacent to a conservation area will only be permitted if it would preserve or enhance the character or appearance of the conservation area or its setting'.

New development in such locations must also be of a high standard of design, respond to the area's special characteristics, and pay particular regard to:

- a. Important views, vistas, street scenes, roofscapes, trees, open spaces, and other features that contribute to the character or appearance of the conservation area;
- b. The retention of historically significant boundaries or other elements that contribute to the established pattern of development;
- c. The relationship to existing buildings and spaces, and pattern of development;
- d. Scale, height and massing, architectural design, established architectural detailing, the use of materials, boundary treatment, and public realm materials.

Planning Policy Framework cont.

- 1.2.6 The amplification of the policy inter alia requires detailed plans and drawings to be submitted for new development in its setting, and sets out an expectation that the highways authority and statutory undertakers use appropriate materials and structures to preserve or enhance the character or appearance of Conservation Areas.
- 1.2.7 Policy HC 2 (iii) goes on to states that permission will not be granted for the total or substantial demolition of a listed building, unless there is the strongest justification and convincing evidence that the proposal is necessary.
- 1.2.8 Policy HC 2 (vi) states that permission will not be granted for the total or substantial demolition of an unlisted locally important building that makes a positive contribution to the character or appearance of an area, unless there is justification and evidence that the proposal is necessary.
- 1.2.9 Also relevant, amongst other policies is Policy PS1: Sustainable Places, which notes that in order to deliver sustainable places and strategically manage the spatial growth of the County, the delivery of new homes, jobs, infrastructure and community facilities must comply with the Plan's sustainable settlement strategy.
- 1.2.10 Policy PS 2: Placemaking and Place Management, requires that development creates quality places by encouraging an approach of understanding and responding to the context and character of the application sites. It highlights tat consideration must be given to not just the building but also the space around it. It specifically requires that:
- "Development should enhance the quality of places and spaces, and respond positively to aspects of local context and character that contribute towards a sense of place. The design, layout and orientation of proposed buildings, and spaces between them, should provide for an attractive, legible, healthy, accessible and safe environment".

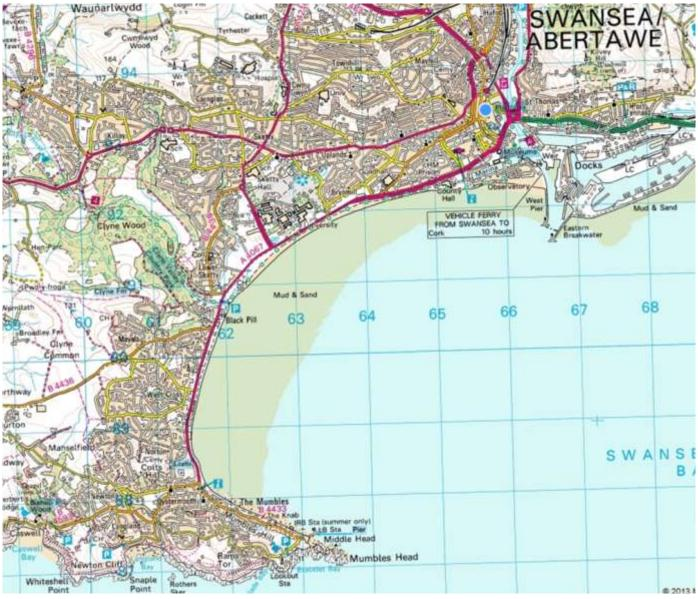


- 1.2.11 Additionally, this Guidance should be considered alongside a suite of SPGs that provide Placemaking and Heritage Guidance for development in Swansea:
- Placemaking Guidance for Residential Developments: Places to Live
- Placemaking Guidance for Infill and Backland Development
- Placemaking Guidance for Householder Development
- The Shopfront & Commercial Frontage
- Development in the Gower AONB.

2.0 LOCATION & SETTING

Location and Context

- 2.1 Mumbles is located at the southern end of Swansea Bay, under a high escarpment of limestone cliffs, approximately 5 miles southwest of Swansea, on the edge of the Gower peninsula. The main road link is the coastal A4067 Mumbles Road from the centre of Swansea.
- 2.1.1 The Conservation Area includes the built-up coastal strip below the cliffs and the rising bowl of land either side of the Newton Road where a significant area of terraced housing denies the contours.
- 2.1.2 Housing on the steeper slopes includes the earliest built—up roads which climb directly up the escarpment and the sites above Overland Road which follow the contours.
- 2.1.3 Mumbles is part of the Oystermouth Electoral Ward and currently has a population of circa 4,100. Comparable areas had populations of nearly 1,500 in 1851 and over 4,100 in 1891. There have been significant changes in the local economy over this period with even the employment in tourism reducing dramatically and now many people work in Swansea which has increased transport requirements.



Landscape and Seascape Setting

2.2 Mumbles Conservation Area has a dramatic setting at a gateway to the Gower peninsula which has determined its history and defined its settlement pattern. The coastal setting along a shallow beach at the southern end of Swansea Bay with long distance views to Swansea, the high limestone escarpment that ends at Mumbles Head and its islands, and the thick belt of mature trees that follows the steep and higher open land, have all provided a strong context and setting for Mumbles and its Conservation Area.



View across Swansea Bay of the settlement following the seafront, with Oystermouth Castle set on higher land. The setting for Mumbles is defined by the sea and the tree belts along the higher land.

- 2.2.1 To the south of the Conservation Area, the steep cliffs are close to the seafront and the pattern of development follows the coast, benefiting from the dramatic bay views. Previously the steep cliffs were quarried to provide local building stone which was transported by the Mumbles Tramway.
- 2.2.2 Above the cliffs is Mumbles Hill Local Nature Reserve which is protected and managed for its species rich limestone grassland and woodland habitats. It also offers superb views across the bay.
- 2.2.3 Further north the escarpment is more shallow and a wider belt of development which follows the contours around the hillside is achieved. To the south of the Oystermouth Castle hill is a broad bowl of land, which though it rises significantly, was fully developed in Victorian and Edwardian times with a wide grid of residential terraces and Newton Road, the main shopping street, following the lowest line uphill.

- 2.2.4 In addition to the densely tree covered cliff face and hill tops there are a number of public spaces:
 - The promenade strip along the sea wall has different types of use and landscaping. From car parking, boat parking, public fenced grassed areas, private outdoor sports areas and a range of hard surfaces and other uses. Selected mature trees add to the qualities of this seafront area. The majority of the green spaces are owned and maintained by the Council.
 - The beach to the south of the promenade is designated as a Site of Special Scientific Interest (SINC) for its importance for overwintering birds.
 - The hill around Oystermouth Castle provides an attractive grassed area surrounded by a thick belt of trees – except where this important setting is used for four areas of allotments. The largest of the allotments is located to the south west of the Castle, reaching up to the Castle walls. The smaller allotment areas are screened by the surrounding tree belt.
 - Just outside the Conservation Area boundary, on Newton Road, is the large Underhill Park – a flat area of sports pitches bordered by trees which provides an important open space setting and outdoor facility for the Conservation Area residents.
- 2.2.5 Within the rest of urban Mumbles there are few open spaces, except for the churchyard around All Saints. The public realm is primarily hard surfaces which display a mixture of materials and signage which need rationalisation and more sensitive solutions to benefit their heritage locations.



The steep tree covered cliffs limit the extent of seafront buildings which overlook the public open space gardens along this part of the promenade, and across Swansea Bay.



Aerial view of the castle showing its grassed hill setting, the screening belts of trees and the allotments site.

3.0 HISTORIC DEVELOPMENT

Origins and Historic Development of the Settlement

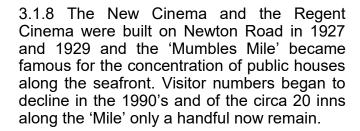
- 3.1 Mumbles has a long and rich history. The submerged foreshore is known to have been covered by an ancient forest and bones of prehistoric animals and mammoths have been found. There is evidence that 30,000 ago there was nearby human habitation with the finding of the Paviland skeleton, and the first crop growers settled 5,000 years ago. Flint axes have been found as have bronze age artefacts and remains of an Iron Age fort. Remnants of a tessellated pavement show a Roman villa on the site of All Saints Church. The Romans were known to be keen on the local oysters and after they left in the C5 - 6th, Mumbles remained as a small fishing community.
- 3.1.1 The Normans arrived in the C11th and first built a timber ringwork and bailey Castle at Oystermouth. After being burnt down in 1116 by Welsh armies it was rebuilt in stone with C12th keep, a freestanding rectangular building with its great hall on the first floor. Another destruction in 1215 led to the de Braose's rebuilding the larger castle in stone with most of buildings still seen today, except the chapel block added in the early C14th. Edward I visited the castle in 1284 but by 1331, the Lords of Gower lived elsewhere and a gradual decline set in. By the C16th, the castle was in ruins.
- 3.1.2 A church on the site of All Saints was first described in 1141, though it is thought to be the location of an earlier place of worship. In the C13th the Normans built a stone church with the western tower a defensive location for the villagers, the Lady's Chapel and south aisle, all still standing today. Because of the increasing population, a northern extension was built in 1860 and linked by an open arcade. The arcade remains, but the rest of the extension was demolished in 1915 for a new church building. Though most was completed, the war and the interwar depression resulted in it not being finished until 1937.

- 3.1.3 The medieval village life was based on fishing and was focused around the narrow streets of cottages called 'slades' that led steeply up Mumbles Hill. A description of Mumbles and Oystermouth in 1690 listed employment in limestone quarries, farms, a colliery in Clyne Valley and oyster fishing. In 1773 Mumbles lighthouse was built on the outer island, which in 1995 was converted to solar power.
- 3.1.4 By the 1800's there were over 170 oyster dredging boats harvesting over 10 million oysters a year. Trade went from strength to strength and from 1850 to 1873, 560 men were employed with oysters exported throughout Britain. In Victorian times an Oyster Fair introduced the fishing season September to May. A slump followed and the industry was finished by a virus in 1920.
- 3.1.5 The opening of the Swansea to Mumbles railway in 1804 brought further changes to the village. In 1806 goods wagons pulled by horses carried a main cargo of limestone. Then in 1807 the first regular horse drawn rail passenger service in the world was introduced as Mumbles began to develop as a tourist resort. Visitor numbers gradually increased with some of the tourists arriving by steamer from Ilfracombe. Steam replaced the horses, and later. In 1898 the rail line was extended to the islands and a pier was opened. In 1916 a RNLI slipway was added to the pier with a boathouse in 1922. The rail service lasted until 1959 when it was closed and the route dismantled.



An 1850s etching of Mumbles village, Mumbles Hill and the lighthouse on the distant island

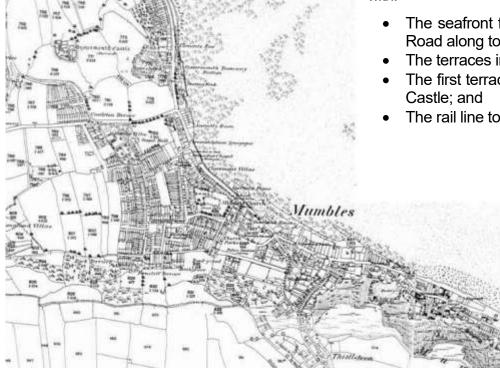
- 3.1.6 Mumbles grew into a significant settlement during the Victorian years. Its unique location, its transport links and the growth of tourism led to a significant growth of the urban area. Oystermouth Urban District was established in 1894 and this later merged with the County Borough of Swansea in 1918. Oystermouth Board School opened on the Newton Road in 1878.
- 3.1.7 The increasing visitor numbers led to additional places of entertainment. A popular dancehall was built at the pier head though this was replaced by an amusement complex in 1966 after the rail line had closed.



3.1.9 Mumbles was already an established settlement before the first OS map of 1876—1881. Houses along the seafront, on a cluster of roads around All Saints church, and the fisherman's houses on the lanes or 'slades' climbing Mumbles Hill (Village Lane, Western Lane and Thistleboon Road) were the oldest parts of the village.

3.1.10 The 1876-1881 OS map identifies the expansion after the mid-century population growth with:

- The seafront fully developed from Newton Road along to the George Hotel;
- The terraces inland behind the Dunns:
- The first terrace on Newton Road near the Castle: and
- The rail line to Swansea.



First Ordnance Survey map 1876 - 1881



Mumbles horse drawn tramway 1870



Mumbles steam train 1877

3.1.11 The 1899 – 1907 OS map identifies the expansion at the turn of the century. Continuing population growth led to increasing demand for housing and supporting commercial and service facilities, and the importance of tourism is reflected in further facilities and redevelopment:

- Terraces have been redeveloped to provide improved accommodation and visitor facilities:
- Seafront terraces have been redeveloped to provide improved accommodation and visitor facilities;
- A significant expansion of the terraces between Queens Road and Overland Road;
- New development along Newton Road including places of worship; and
- The extension of the rail line to the pier and islands.



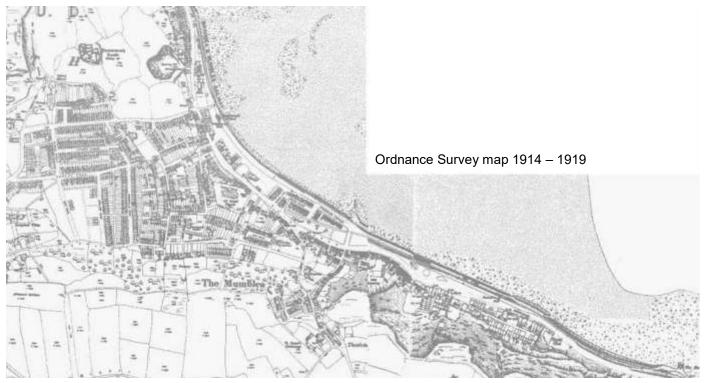
Mumbles (1900) from the castle with the rail line to the pier, recent urban expansion and the surprising lack of trees on Mumbles Hill



Newton Road 1920's

3.1.12 The 1914–1919 OS map identifies the continuing growth of Mumbles during the prewar years. Housing developments of terraces increased in the Queens Road and Newton Road area and further redevelopment occurred along the seafront:

- Additional seafront terraces have been redeveloped;
- Further expansion of the terraces between Newton Road and Overland Road;
- Newton Road is almost completely builtup, except for areas of the north side; and
- The map shows evidence of the wooded areas expanding along the steep slopes of Mumbles Hill.



Archaeological Significance

- 3.2 Significant archaeological finds have been made throughout the Mumbles area. Artefacts and remains from prehistoric animals, the earliest human habitation, the Iron and Bronze ages and Roman occupation have been found. The Norman castle and church identify the potential for examples of the mediaeval settlement, and there is the likelihood of further interest from the period of growth and change during the C18th.
- 3.2.1 Swansea Council is required to take archaeology into consideration as a material consideration when determining a planning application. Information on all known archaeological sites and finds in and around Mumbles is included in the County Sites and Monuments Record (SMR). The Oystermouth area is defined in the LDP as an Archaeologically Sensitive Area.
- 3.2.2 Planning Policy Wales (Edition 10, 2018) identifies the key issues and policies related to Archaeology in Section 6: Distinctive and Natural Places and particularly section 6.1 'The Historic Environment'. This guidance is supplemented by TAN 24: The Historic Environment.

- 3.2.3 The key considerations are that appropriate management is essential to ensure that the assets survive in good condition and where nationally important archaeological remains, whether scheduled or not, and their settings, are affected by proposed development there should be a presumption in favour of their physical preservation. However, there may also be hidden archaeological potential which could assist the understanding of the early urbanisation and development of this area.
- 3.2.4 Where a proposed development is likely to disturb the ground within the and Conservation Area could archaeology, Swansea Council will require further information before determining a planning application. This may be required in the form of a desk based study or an archaeological evaluation. In order to protect the archaeological remains it is sometimes necessary to modify proposals or carry out an excavation development takes place.

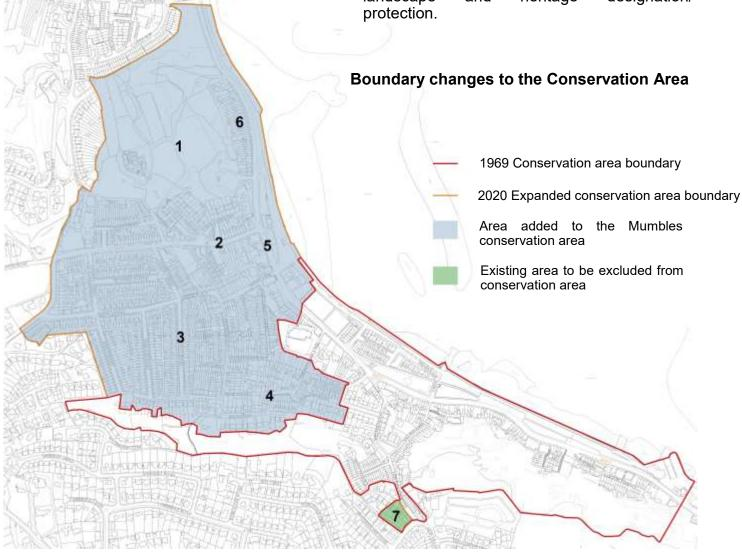


View of Oystermouth Castle and Castle Road 1900

4.0 CONSERVATION AREA BOUNDARY

Amendments to Original Boundary

- 4.1 The Mumbles Conservation Area was designated in 1969. Although there have been a number of considerations to extend this boundary between 1987 and 1991, the original boundary has remained until it changed as set out in this Conservation Area Character Appraisal and Management Plan.
- 4.1.2 Conservation The Area undertaken to inform this Conservation Area Character Appraisal and Management Plan comprehensively considered the need for adjustments to the boundary. The Review process confirmed that significant adjustments should be made to take account of the historic value and interest of areas with potential for conservation to the north of the current boundary, including Oystermouth Castle.
- 4.1.3 The diagram below identifies the areas added to the 1969 Conservation Area boundary and the reasoning is discussed below with areas 1, 2, 3, 4, 5 & 6 identified as proposed additions, and the small area 7 recommended for omission.
- 4.1.4 There are no changes to the original boundary around the cliff faces, as the Review confirmed the importance of the inclusion of the steep wooded hillsides that overlook the built Conservation Area and create a strong edge and setting for the historic townscapes.
- 4.1.5 Further extensions to the woodlands to the west of the Castle, the top of Mumbles Hill and to Mumbles Pier have not been included as they do not relate directly with the built form of the village and are subject to other landscape and heritage designation/ protection.



Current and Potential Conservation Area boundaries showing added and removed areas

1. Oystermouth Castle Area

Oystermouth Castle is Listed Grade I and a Scheduled Ancient Monument. It sits on a grassy mound of a hill as key focal point and is surrounded by mature wooded boundary. A Conservation Area designation adds to the potential management of this sensitive area.

The main access to the castle is by way of Castle Avenue, a road of attractive C20th houses. Though not of historic value, this short road provides an important context and arrival setting and requires Conservation Area management and controls.



Views up Castle Avenue with stairs into castle grounds

2. Newton Road Commercial Area

The Newton Road shopping area provides a focal point for Mumbles residents and visitors. The attractive townscape along a steep incline was built up throughout the second half of the C19th and early C20th and though it includes a mix of building styles, most are three storey Victorian gabled terraces with bay windows.

Although some details and shopfronts have been changed this area retains its overall heritage characteristics.



Newton Road

3. The Residential Terraces Area

Either side of the Newton Road are areas of planned Victorian terraces. All retain many original features and designs creating attractive heritage streetscapes with the later streets having gabled ends facing the roads. The oldest streets are to the north of Newton Road and the areas nearest to the sea.

The area south of Newton Road was developed gradually over the second half of the C19th but it has retained the terrace form and the grid layout of the streets.

4. Overland Road (east end)



Views up Oakland Road

As the grid layout reached the steeper slopes of Mumbles Hill the street layout changed to follow the contours. Some fine Victorian and later Edwardian terraces benefited from the steep slopes with steep front gardens above Overland Road and magnificent views over Swansea Bay.

The popularity of this area has led to infill developments and roofspace extensions. The heritage qualities of this are in need to be protected from further inappropriate change.



Overland Road

5. Mumbles Road near the junction with Newton Road

The area between the current Conservation Area boundary and the Newton Road junction includes a surprising mixture of historic buildings and one late C20th building which demonstrates how inappropriate form and materials can detract from a heritage streetscape.

The area was built up before the OS map 1876 and many of the original buildings remain from this period.



Mumbles Road (above and below) includes a mixture of heritage buildings up to the White Rose inn at the junction of Newton Road.



6. Northern Seafront Approach

This area lies to the east of Castle grounds and comprises of a long row of buildings (predominantly dwellings) on the west side of Mumbles Road which front outwards towards the sea, as well the green spaces and promenade between Mumbles and the sea. This area includes the 'Oystermouth Square' potential development site and seafront car parks.

This area forms an integral part of the sweep of seafront development overlooking Swansea Bay and provides the seafront approach to the more urbanised/developed part of Mumbles.



Terraces fronting onto Mumbles Road and the seafront.

7. Thistleboon Road / Higher Lane

This is an area of modern development at the top of Thistleboon Road that does not contribute to the character or special interest and therefore is to be omitted from the designated area.



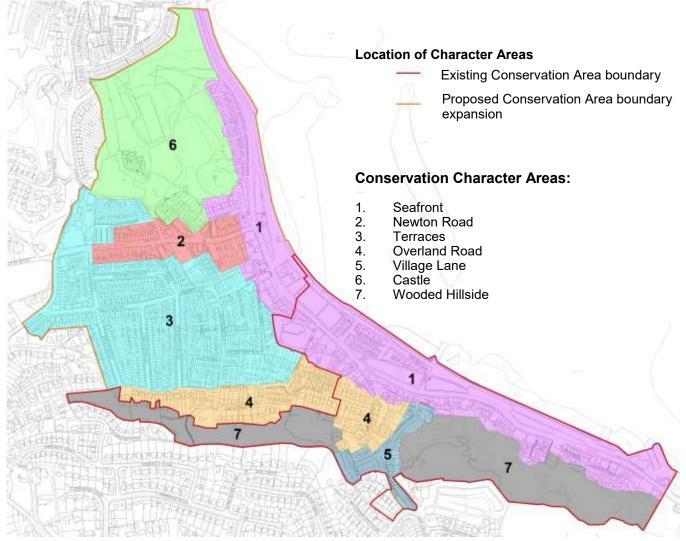
Western Close off Higher Lane

5.0 CHARACTER AREAS

Identification of Character Areas

- 5.1 This appraisal of the Conservation Area identifies several distinctive 'Character Areas', including the extension area, that are based on the periods and design of development, the density of development and their use. These Character Areas are indicated and described below.
- 5.1.2 The purpose of describing the key characteristics of each Character Area is to provide guidance for the consideration of any renovation or redevelopment proposal for that area, and to ensure it is appropriate within its local heritage context and does not damage its historic townscape.
- 5.1.3 The policy guidance and design principles described in Section 7.0 provide a recommended approach for both owners and local authority officers reviewing proposals for change in the built environment with an emphasis on the protection of the heritage.

- 5.1.4 The brief appraisals of each Character Area identify the main development forms, their layouts and the principle details that need to be respected. Section 6 provides an overall assessment of the conservation issues and lists the main positive and negative issues with the assets and problems which relate to all Character Areas.
- 5.1.5 Within each Character Area, notable buildings of historic or architectural interest are identified as 'Focal Buildings'. All other heritage buildings and terraces that contribute to the streetscape are identified as 'Positive Buildings' though some display inappropriate repairs and alterations. Those buildings that are of inappropriate scale, materials or design and damage the historic character of the Conservation Area are shown as 'Negative Buildings'. All others are considered as Neutral.



Seafront Character Area

- 5.2 Mumbles seafront provides the 'public face' of the town and as such, its townscape qualities and character are particularly important to protect, improve and enhance. The development along much of its length has a long history. The seafront was fully built up by Victorian times when many of the current terraces replaced earlier buildings. Edwardian buildings followed and it was not until the later C20th and early C21st when significant further changes occurred.
- 5.2.1 Within this Character Area, the long line of sea facing development on the western side of the Mumbles Road from the long row of sea facing buildings which form the northern seafront gateway to Mumbles Road, past the Newton Road junction to the narrowing of the developable land past Verdi's restaurant to the south, presents the main townscape.
- 5.2.2 Two 'islands' of buildings break the almost continuous sea views:
 - the commercial group that starts at the Dunns Lane junction with a striking two storey brick corner building with horizontal plaster banding, followed by brick and rendered properties, and ends with the recently built, 'Oyster Wharf' development; and
 - a residential area including Cornwall Place, Devon Place and Promenade Terrace opposite the Western Lane junction with Mumbles Road. The late Victorian properties are terraced, mostly three storey and built in brick, with a row of lower two-storey C20th semidetached houses. A few of the Victorian houses at the Mumbles Road junction have commercial uses.



The Dunns with the Methodist Church and commercial unit opposite on Mumbles Road



Oyster Wharf, Mumbles Road facing elevation (above) and seafront facing elevation (below)



- 5.2.3 Otherwise, the area between the Mumbles Road and the sea wall is public open space:
 - at the northern end, the area between the Norton Road/Mumbles Road junction running past the sea facing dwellings to the east of the Castle and up to the Mumtaz restaurant, comprises of the promenade and buffering areas of grass between this and the highway. The area opposite the Newton Road junction has proposals for a new development called 'Oystermouth Square' which is subject to a Supplementary Planning Guidance development brief which seeks to strike a balance between active frontages, mixed uses, retained parking, public realm, access for all to seafront and view from Newton Road to the sea. Currently used for surface car parking, this site is screened by a small area of trees and grass.

- between the two built-up areas are tennis courts and bowling greens lined with trees. An attractive small sports pavilion provides a heritage note;
- between the Mumbles Road and Devon Place, and to the south is a public park area defined by low railings. The two plots of land with mature trees and grass provide an public facility and visual interest. A small shelter and store room provides another attractive heritage note;
- to the south of the parks, hard surfaces prevail with car parking areas and a boat park, owned and operated by the Council, that are screened by a low wall; and
- at the end of the Conservation Area is the attractive modern design of the single storey Verdi's restaurant with outside seating and a view over the slipway and across the Bay to Swansea.
- Linking these spaces is the sea wall promenade – a hard surfaced pedestrian and cycling route which follows the line of the historic tramway line.
- 5.2.4 Behind the line of the sea facing terraces on the west side of Mumbles Road, and on higher land, is the parish church. All Saint's Church is Listed Grade II and is notable for its medieval fabric and interior detail. The higher position, within its churchyard, provides views of its stumpy castellated tower from the sea.
- 5.2.5 The significant townscape characteristics of this Character Area are created by the lengths of three storey terraces interposed by a variety of buildings on the west side of Mumbles Road. Though they maintain common qualities, the different designs and mixture of commercial and residential uses introduce variety and visual interest.

- 5.2.6 Key townscape characteristics to be respected include:
 - The mix of two and mainly three storey Victorian and Edwardian terraces that provide a consistent visual theme to the continuous frontage;
 - Whilst there is a variety of scales and designs, unity is provided by rendered buildings with light or pastel colours and slate or slate effect roofing. Other materials are occasionally used, with the later properties tending to have more gable-ends facing the road.
 - The fenestration mainly follows a vertical C19th pattern which adds to the rhythm and qualities of the heritage streetscape.
 - The numerous public houses scattered along Mumbles Road create important focal points for the local economy and visual qualities of the continuous frontage. Most are notable buildings – eg. The George, The Village Inn and The Antelope.
- Further north from All Saint's Church, to the Newton Road junction, the mix of uses becomes more commercial and introduces public buildings. Other than an inappropriate C20th late brick development with ground floor shopping, the buildings are of historic interest. The old Post Office is next to the Methodist Church Listed Grade II, and after Dunn Street are a mixture of two storey buildings including corner Edwardian shop, Mount Zion Hall, group of shops with a variety of heritage designs, and older, lower buildings leading up to the three storey White Rose inn and a late Victorian group of two storey brick shops on the facing corner. To the north of this lies a long row of 2 & 3 storey buildings which define the seafront approach to Mumbles from the north. frontages present an important heritage streetscape and gateway to Mumbles.



The White Rose Inn on the junction of Mumbles Road & Newton Road



Recently converted and extended Conservative Club, 672 Mumbles Road



Bristol Channel Yacht Club (grade II listed building)

- 5.2.7 Throughout the length of the seafront there are notable buildings that have qualities or characteristics that make them **focal points** and important heritage features in the streetscape. Along Mumbles Road these include:
 - The White Rose Inn; the Methodist Church; the former Post Office; The Village Inn; the recently converted Conservative Club, The George Inn; 722 Mumbles Road, and the Bristol Channel Yacht Club building.
- 5.2.8 There are few **negative** buildings which are of inappropriate scale, materials, design or massing and create a negative effect on the historic character of the Conservation Area:
 - the late C20th row of six shops to the south of the Post Office built in brick with unsympathetic fenestration and flat roofs;
 - No's 664 668 Mumbles Road, a two– storey terrace which introduces new materials, fenestration and roof lines which do not accord with their neighbours;
- 5.2.9 **Neutral buildings** are mainly C20th and are unobtrusive because they respect the scale, materials and detail of surrounding properties, though some are older properties that have been heavily altered and no longer preserve the character of the Conservation Area. There are a number of examples on the Mumbles Road where improved attention to design using heritage forms and details would improve their appearance in the townscape.
- 5.2.10 The major concerns along the Mumbles Road are the gradual replacement of heritage details with inappropriate designs and materials, and examples of poor maintenance. Many of the historic terraces display examples of these issues that are changing their historic character and altering the townscape.
- 5.2.11 The protection, improvement and enhancement of the long Mumbles Road frontage should follow the guidance set out in Section 7 Policy Guidance and Design Principles. Of particular importance will be the need to recognise that the scale, height and massing of any development accords with the historic characteristics of the area.



Townscape characteristics along Seafront Character Area

Newton Road Character Area

5.3 Newton Road includes the main shopping centre of Mumbles. Although it was built up gradually over many years, it has retained a common form and scale of three storey terrace design which creates the attractive townscape. The road rises gradually from the seafront with a steeper section in the middle of this Character Area. Throughout its length there are striking views of Swansea Bay.

5.3.1. The Newton Road Character Area includes three distinct zones:

- From the Mumbles Road at the base of the hill, up to the junction with Castle Avenue. This length is predominantly three storey terrace development with ground floor shopping. Other notable buildings include Castleton Walk, the market building in a converted cinema with its traditional front elevation; the three storey Georgian styled brick building now used as a café; and the facing Castleton Chapel, an small attractive red brick chapel.
- The steepest part of the hill, between Castle Avenue and Castle Road includes the modern Police Station and the Ostreme Centre in a grassed setting on one side and the former British Legion site opposite which has recently been redeveloped for mixed use with ground floor retail use and residential apartments above. The character of this development has sought to reflect Newton Road with repeating gables, first floor bay windows, red brick and slate roof whilst incorporating a modest scale foodstore with undercroft parking.
- At the top of the hill, above Castle Road and ending at Castle Street on the north side and Stanley Street on the south side, are further three storey terraces of shops. The Tabernacle Reformed Church is the only other notable building in this section of the Conservation Area.

5.3.2 The oldest part of this Character Area is the northern side, at the top of the hill. The long terrace of three storey shops backing onto Castle Street was built before the OS 1876 mapping, with a few houses on the facing side of the road. By 1899, small groups

of shops has been built at the higher level facing the original terrace, and the first group of shops next to the White Rose inn on the south side near the Mumbles Road.

5.3.3 The 1914 OS map shows that the rest of the south side of Newton Road had been built, except for a short length at the steepest part of the hill. The shops on the north side, between the Mumbles Road junction and Castle Avenue, were completed during the inter-war period. This left the steep land between Castle Avenue and Castle Road which has now been developed with a Police Station and the community facilities of the Ostreme Centre.

5.3.4 The key feature of this shopping area is the townscape continuity created by the three storey terraces and shopfronts (many original). The consistent height, the rhythm of the repeated first floor bays and large gable dormer windows and the use of materials unifies this area. A more consistent design approach should limit the multitude of shop front designs while still creating the lively appearance and overall visual interest.



View up Newton Road including Castleton Chapel and former British Legion development on the left (and below) and the Ostreme Centre to the right



5.3.5 The terraces built in different periods each have identifying features. Though the majority have gable dormers and bay windows which is the fundamental design theme of the area, there are groups with flat topped dormers and no bays, some have brick walls while the majority are rendered, and many have semi-circular windows into the gable.

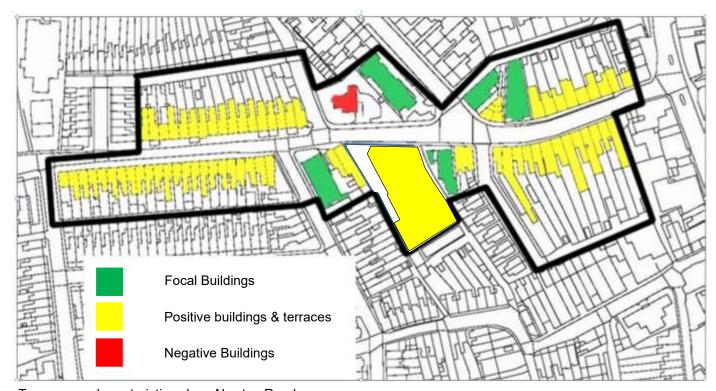
5.3.6 The length of shops built in the 1920's and 30's on the north side at the bottom of the hill present the most significant variations. The lack of gable dormers and the fixed canopy over the pavement introduces new forms but first floor bay windows reinforce the townscape rhythm.



View from the Mumbles Road showing the White Rose (left) and the attractive townscape impact of the three storey terrace commercial area of Mumbles climbing uphill. The variations of terrace design can be seen on the right where the newer buildings lack the gabled dormers and include a fixed canopy as it is the sunniest side of the street.



An example of the typical terrace of shops in this Character Area. The gable dormers and first floor bays create the attractive characteristics of this streetscape and limit the impact of the loss of heritage details on many buildings – chimney pots and stacks, decorated bargeboards, replacement fenestration with variety of designs, and inappropriate shopfronts and doors.



Townscape characteristics along Newton Road

Terraces Character Area

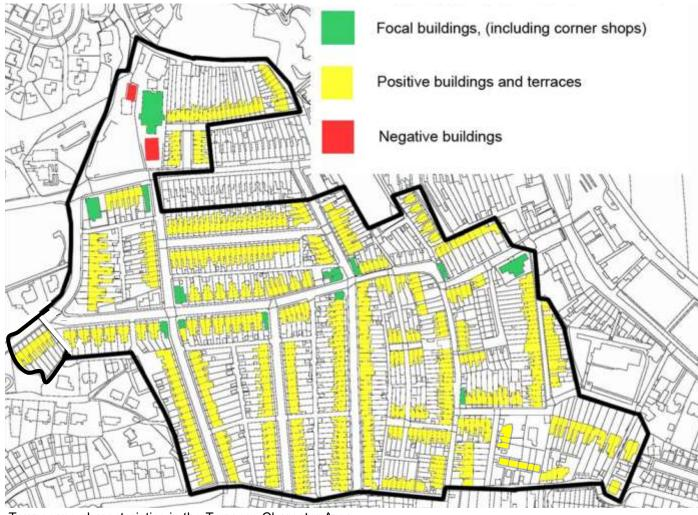
5.4 The large residential Character Area of Victorian and Edwardian terrace houses is notable for its consistent form, for the retention of its heritage characteristics and the visual quality of the range of designs. It spreads over a significant bowl of land to the north of Mumbles Hill and south of Oystermouth Castle.

5.4.1 The earliest development occurred on Castle Street, close to the castle, and the largest area started behind the seafront buildings. By the time of the OS 1876 map, over a third of the area had been built up. Building continued up to the end of the century in small pockets with the most substantial area between Queen's Road and Newton Road. Up to the OS 1914 map, development focused on Queen's Road and along Woodville and Oakland Roads to the south, with short terraces at the top of the Newton Road hill.

5.4.2 The final phase, in the south west of this Character Area, was completed after the First World War on Oakland and King's Roads.

5.4.3 The narrow stone walled Lime Kiln Lane on the north west boundary of the area provides a historic link to the lime kilns further up Castle Road. It borders Oystermouth Primary School which was first opened in 1860 with an attractive stone group of classrooms. Extensions both north and south have partly hidden this historic building and the box-like building facing Newton Road is particularly inappropriate in this heritage setting.

5.4.4 Throughout this consistently residential area only two other public buildings create notable focal places – Oystermouth Library on Dunns Lane, a grade II Listed art deco style single storey building; and Mumbles Baptist Church, built 1910, on the corner of Newton Road and Langland Road.



Townscape characteristics in the Terraces Character Area

5.4.5 The large residential area follows a grid-like layout and flows over the slopes of the land creating interesting views, spaces and streetscapes as the streets step down the hills. Although the terraces present a consistent form and massing, there is significant variation in the designs of each row.

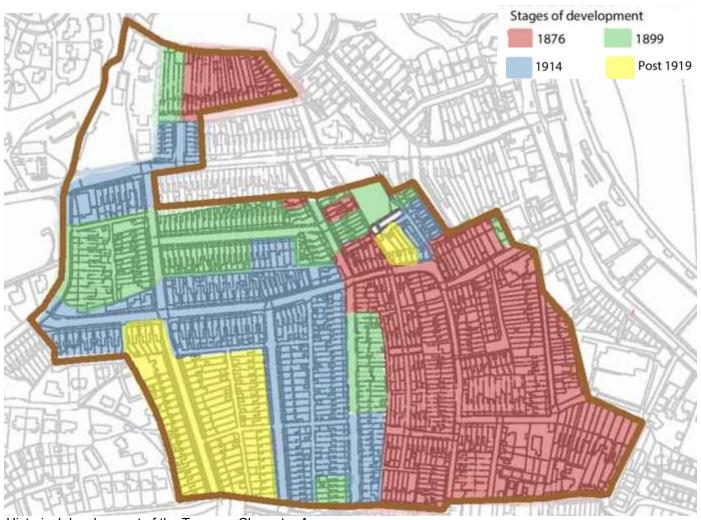
5.4.6 The earlier groups tend to be plainer with less decoration or embellishment. As the stages of development of this Character Area progressed, the terraces gradually display ground and first floor bay windows, gable dormers, variations in fenestration and narrow front gardens in addition to increased decoration and mouldings. Of note are the strong designs at corners where corner shops and corner turning houses are a positive feature of the area and focal buildings.

5.4.7 Though most owners have been successful at maintaining their properties, there has been widespread loss of character to houses, along these historic terraces with

many displaying inappropriate changes to detailing and selection of materials.

5.4.8 In particular, replacement fenestration has introduced new materials and window types with variations of glazing bars; the replacement of traditional slate roofs with differing colours of tiling; the removal of chimney stacks and pots; the introduction of over large dormer windows and roof alterations; and the introduction of new materials for use as front garden boundary walls, is gradually changing the historic streetscapes and damaging the design rhythm of the terraces.

5.4.9 In spite of these concerns, the street layouts, the form and massing of the buildings and the significant number of properties which have retained their historic character has ensured the importance and attraction of this Character Area.



Historical development of the Terraces Character Area

Terraces Character Area (continued)

5.4.11 The following images are examples of the variable built form within the Terraces Character Area:



An early Victorian terrace stepping down the hill with sea views. Changes to window materials and glazing bars and the introduction of an unexpected porch detail have altered the uniform character of the row



Mumbles Baptist Church on the corner of Newton Road and Langland Road with attractive three storey terraces in the background



Examples of later Edwardian designs (above and below) in the last stage of development of this area show the introduction of new design details – gable ends and new glazing bar patterns; and materials – brick walls and hanging tiles



Former Coastguard cottages off Upper Church Park





Further examples of early Victorian terraces with their plainer designs facing a later row with ground floor bays



Oystermouth Library, Listed Grade II

Overland Road Character Area

5.5 The Overland Road (east end) Character Area follows the contours around Mumbles Hill and includes the steeper land above Overland Road and the Terraces Character Area, and below the steep wooded slopes of Mumbles Hill – Character Area 6. In most cases the buildings are of a slightly later period – the end of the C19th and early years of the C20th, but many later houses and terraces have been built to benefit from the proximity to the town centre and the stunning views across Swansea Bay.

5.5.1 The resulting mixture of housing types adds to the interest of this Character Area, and it is only in cases of poor design and inappropriate layout that occasionally detract from its heritage interest and visual qualities.

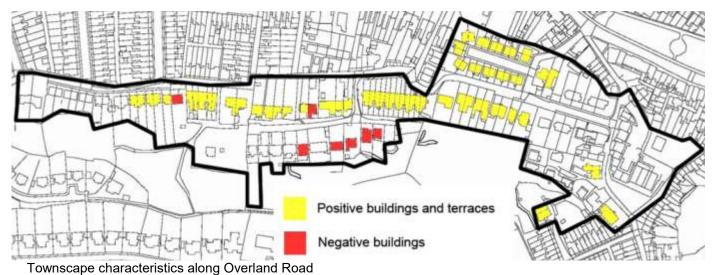
5.5.2 In the west part of this character area are a row of plain rendered 1950's semi-detached houses with small front gardens. These are followed by a group of 1930's semi-detached with period architectural detail, a single late C20th house and a variety of early C20th terraces and groups — some with a third storey gable dormer, with longer front gardens benefiting from the height, and together creating an attractive row of properties looking over the Terrace Character Area to Swansea Bay.

5.5.3 The middle length of the narrow Overland Road is bounded to the south by a continuing mixture of late Victorian, Edwardian and more recent properties in short terraces, semi-detached and individual

buildings. All have longer front gardens that rise steeply to the house providing good long distance views. Some have garages built at road level. A steep route leads uphill to Broadview Close, a parallel line of eleven detached houses built in modern designs in the late C20th. The height of these properties needs to be controlled to limit their impact on the wooded slopes behind.

5.5.4 Following eastwards around a bend past the properties on Church Park Lane, the length of Overland Road up to the T-junction at Western Lane, the large semi-detached Edwardian houses are soon replaced by mid C20th and late C20th designs. On the downhill side a cul-de-sac of small brick semidetached house provide an incompatible Although most of these modern properties are inappropriate for conservation, it is important that they are included to ensure any future changes reflect the aims of Conservation Area and their sensitive locations.

5.5.5 Key concerns throughout this Character Area are to protect and retain heritage detail, to ensure any changes and new development respect the aims set out in Section 6. In particular, roof extensions and the introduction of 'picture' windows needs to be controlled to limit the impact on neighbours and to protect the long distance views of this sensitive area against its wooded backdrop.





Example of a late Victorian grouping where property on the right has lost some of its heritage detail – fenestration, decorated bargeboards and ground floor bay window surround



As the slope of Overland Road increases, the views over Swansea Bay influence the designs with bay windows on both floors to benefit from the panorama over Mumbles



Mix of designs - new build on left, early C20th houses in distance and Victorian terrace where Overland Road



The range of Victorian and Edwardian designs of properties introduces variety and interest along the edge of the Conservation Area



Eastern end of Overland Road comprising older properties uphill and Park Avenue cul-de-sac located below.

Village Lane Character Area

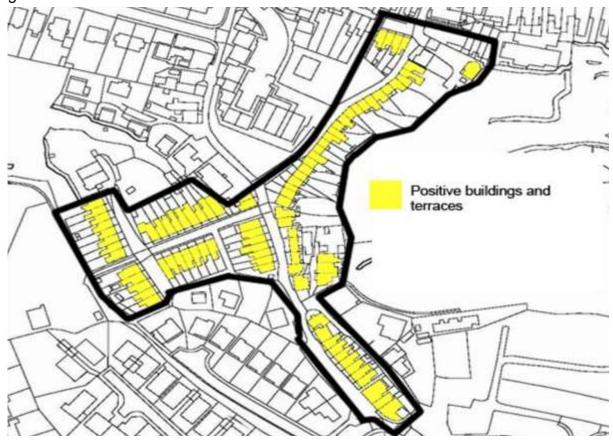
5.6 The Village Lane Character Area includes the traditional fisherman's village of Mumbles up Village Lane, Thistleboon Road, Tichbourne Street and Bryn Terrace. Other comparable lanes or 'slades' with fisherman's cottages off the Mumbles Road and up Mumbles Hill include George Bank and Clifton Terrace, Hallbank and the steps up to Dickslade.

5.6.1 The steep and very narrow Village Lane was not designed for road vehicles. The small and simple traditional terraced cottages follow the curves in the road along its eastern side. They face the stone wall across the lane with views over of Swansea Bay. Many of the properties have been sensitively renovated with rough cast rendered walls painted in pastel colours, six pane sash windows reintroduced and painted window surrounds. Roofs should use slates but a number have red tiles which changes the composition of the terrace grouping.

5.6.2 The terraces higher up Village Lane show increased loss of heritage detail with some inappropriate windows, doors and roofing materials.

5.6.3 Thistleboon Road continues to climb Mumbles Hill up to Higher Lane and the Conservation Area includes the properties on both sides over its lower length and just the eastern side and the facing stone walls to omit new housing development at the top of the hill. The boundary stone walls are a fundamental part of the heritage composition and link the historic terraces. Most of the terrace cottages that line the road have narrow front gardens bounded by stone walls, though some are unfortunately being replaced by other materials. As coordinated renovation has been implemented, a number of the properties have lost heritage features.

5.6.4 Tichbourne Street climbs steeply from near the Village Lane and Thistleboon Road junction and connects to Bryn Terrace which follows the contour. Both roads include similar small rendered terrace properties with narrow stone walled front gardens. Many cottages have been appropriately renovated but access difficulties have limited attention to some heritage detail on the historic fisherman's homes.



Townscape characteristics in the Village Lane Character Area



Renovated fisherman's cottages on the steep Village Lane as it climbs Mumbles Hill. The facing stone walls screens the land sloping down to the seafront but permits views over Mumbles / Swansea Bay



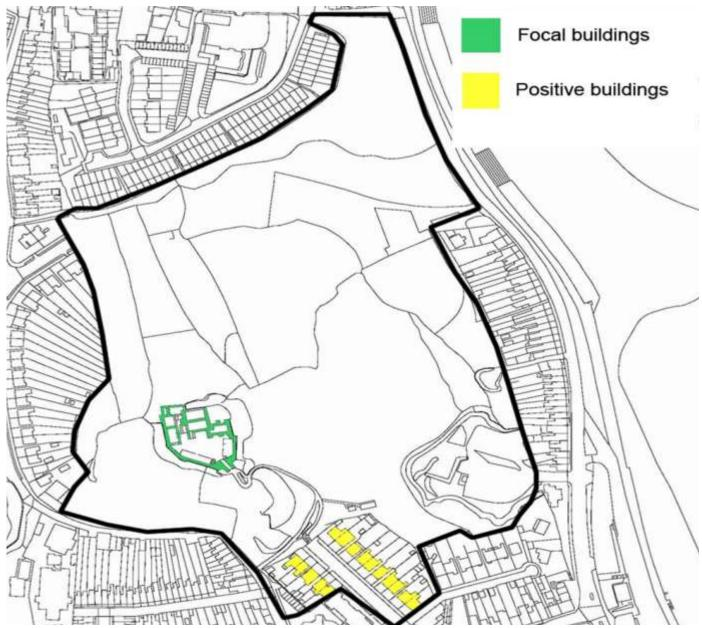
Top of Thistleboon Road showing the traditional two storey terraces stepping down the hill. Narrow roadway and problems for parking throughout the Character Area.

Castle Character Area

5.7 Oystermouth Castle sits on a small hill overlooking Swansea Bay, the coastline and most of Mumbles. It is surrounded by a large green area with a significant part covered by mature woodland. Four of the open spaces are used for allotments including the largest to the south west of the castle that almost reaches the castle walls. The main grassed area is to the south and east of the castle where the trees now screen views of surrounding buildings, the quarry car park and the seafront. The other significant open space is Castle Acre in the north of the site.

5.7.1 The historical importance of the castle in its dominating location has resulted in the need for recent renovations and the introduction of a visitor centre. The high stone wall along the Castle Road boundary to the south west provides an important visual edge which opens up for an access to the castle near the top of Castle Avenue.

5.7.2 As Castle Avenue is on a principal axis and is an important access from Mumbles, it is included in this Character Area. This route is bounded by attractive 1930's semi and detached houses and is a significant part of the context of the castle.



Townscape characteristics in the Castle Character Area



Oystermouth Castle sits within expansive grounds

Hillsides Open Space

5.8 Though the two lengths of wooded hill face around Mumbles Hill are mainly too steep for significant built development, they are of particularly important undeveloped backdrop and a skyline above the Conservation Area. The mature trees provide an important backdrop to the historic terraces and townscapes of Mumbles.

5.8.1 The two narrow lengths of woodland follow the steep escarpment and are separated by the Village Road Character Area.

5.8.2 Further open space around Mumbles could have been considered for inclusion in the Conservation Area, i.e. to the west of the castle grounds, and the rest of Mumbles Hill, but other woodland does not have the direct links as the setting for historic townscapes and is protected by its landscape designation.

5.8.3 Appropriate woodland management is required for this important resource to ensure its sustainable future as a visual framework for the Conservation Area. Similar actions will be needed to protect the tree belts around the castle.



View of the western length of woodland that follows the escarpment as a backdrop to the Terraces and Overland Road Character Areas



View from the Promenade across the bowling green demonstrates the importance of the impact of the eastern length of woodland on Mumbles Road properties and the Seafront Character Area

Key Heritage and Townscape Qualities

5.9 Mumbles is noted for its terraces - whether along the seafront, in residential areas or on shopping streets. The continuity and quality of the terrace heritage architecture is notable and presents important townscapes. The use of muted pastel colours gives continuity and character. The sloping and steep landform introduces much of the visual appeal and the way in which the terraces adapt creates the interest of spaces, views and rooflines.

5.9.1 Other than Oystermouth Castle. individual buildings heritage of architectural note which create focal points are limited to churches, inns and a few public buildings. This has resulted in a short selection of Listed buildings both within the current and proposed Conservation Areas. Other notable focal buildings which should be recognised should be designated as Locally Listed buildings – see section 7.8.

5.9.2 Grade II Listed buildings within the current Conservation Area:

- All Saints Church
- 1/2/3 Southend Villas
- Bristol Channel Yacht Club
- Princes Fountain
- Turnpike Trust Boundary Stone

5.9.3 Grade II Listed buildings within the proposed extension to the Conservation Area:

- Mumbles Methodist Church
- Ovstermouth Library
- Tabernacle, Newton Road.

5.9.4 Grade I Listed buildings within the proposed extension to the Conservation Area:

Oystermouth Castle



Southend Villas, Mumbles Road



Tabernacle, Newton Road

5.9.5 Much of both the visual interest and the heritage character has been a result of the context and setting of Mumbles Conservation Area. The coastal setting with striking views across Swansea Bay, the location below and on the slopes of the Mumbles Hill escarpment, and the strong belts of mature trees that wrap around the Conservation Area reinforce the qualities of the historic townscapes.



6.0 IDENTIFICATION OF CONSERVATION ISSUES

General Conditions (SWOT Analysis)

6.1 The expanded Mumbles Conservation Area includes historic seafront buildings and terraces, a grid of traditional terraced housing streets, the core of the early village climbing the hillside, the Victorian shopping area, the castle and its surroundings and the steep wooded backdrop of the boundary cliffs. The protection and improvement of the heritage qualities of these areas are fundamental for the future of the local economy and the means to ensure its conservation.

6.1.2 Although the majority of these historic townscapes have been retained, there are a number of concerns for its future that need to be addressed. This Management Plan needs to build on the local strengths of the characteristics of the settlement to make certain the opportunities for its future are appreciated. The current concerns and problems identified require action to ensure the potential benefits for the residents and visitors to Mumbles are achieved.

6.1.3 Key issues affecting the management of the Conservation Area are:

Strengths:

- Significance and examples of the role of Mumbles in the history of South Wales;
- Setting and views created by the dramatic coastline, wooded cliffs and beaches;
- Coastal setting and the tourism importance of its role as a visitor destination;
- Importance, variety and considerable number of high quality historic buildings and townscapes throughout the proposed Conservation Area;
- Integrity and completeness of the historic street pattern of the area reinforced by the consistency of the building line and overall scale and massing of buildings – even amongst those 20th century buildings that have inappropriate designs;
- Consistent integrated quality of the heritage environment;
- Distinctive planned grid form of the area near the castle;
- Notable buildings providing focal points of interest along the seafront;
- Success of the recent Oyster Wharf development.

 Locational advantages of nearby beaches, golf courses and the Gower AONB for the leisure and tourism economy; and

Weaknesses:

- · Decline in the traditional high street;
- Visual impact of vacant shops, inns and upper floors;
- Unsightly shop signs that dominate and/or disrupt the original architecture;
- Poor quality of replacement materials and detailing on many heritage buildings;
- Lack of appropriate maintenance and care for heritage details;
- Inappropriate designs and materials of some new and enveloping development;
- Incomplete enhancement of public realm;
- Limited delivery access to some shops creating traffic congestion;
- Lack of adequate car parking and its impact around the shops, the seafront and the dense housing areas.

Opportunities:

- Improvement of heritage building maintenance and management;
- Limit heritage loss through increased planning and design management and guidance;
- Further sensitive regeneration of key sites and townscapes;
- Potential funding opportunities for sympathetic restoration/improvement works to commercial units e.g. Mumbles Community Council.
- Potential for assistance with grant aid funding along the seafront,
- Reuse of underused and vacant floor space;
- Increase in the seafront and town centre economic viability and sustainability by targeting niche markets with the development of specialist shopping and leisure sectors;
- Marketing of town centre heritage with interpretation initiatives including walks tracing the history of the town, the harbour and its buildings;
- Traffic and parking management to reduce adverse impacts; and
- Increase the attraction of the seafront public open space.

Threats:

- Continuing economic difficulties for shops and businesses may discourage further private investment;
- Increase in unused buildings lead to sense of neglect and decline;
- Resistance to appropriate controls on historic building maintenance and alterations:
- Inappropriate designs of new infill buildings, extensions, shopfronts & alterations;
- Increasing traffic movement and parking impact;
- Lack of resources to maintain higher quality public realm within the Conservation Area;
- Continuing competition from out of town retailing and nearby Swansea; and
- Further changing demands for leisure and tourism.



Inappropriate shopfronts and signage (above and below) can detract from original features



Positive Assets

6.2 The special heritage characteristics of interest that need to be protected and enhanced include:

The overall character and setting of the Conservation Area which clusters around the seafront with the Swansea Bay and the wooded backdrop forming strong visual boundaries to the historic settlement.

The contrasting built heritage qualities of the Character Areas from the three storey seafront streetscape to the predominantly two storey area of terraces and the Newton Road shopping area, the Conservation Area includes a variety of historic townscapes.

Individual incident buildings and structures of particular heritage merit and/or locational impact which enliven the streetscapes with focal buildings.

Significant townscape groups of buildings such as the Victorian and Edwardian terraces that combine to create an attractive variety of scale and design throughout the Conservation Area.

Long distance views from the Conservation Area of the coastal setting that need to be protected from inappropriate development.



Bristol Channel Yacht Club, a listed building located along Mumbles Road

Negative Issues

6.3 The key negative issues and problems within the Conservation Area are:

Inappropriate Building Alterations and Repairs:

6.3.1 A significant number of buildings within the Conservation Area display a loss of some of their traditional heritage qualities that are gradually changing the overall historic townscapes. The main examples are:

- Loss of heritage details and materials including low quality repairs;
- Use of render and other non-heritage wall finishes:
- Use of inappropriate roof materials;
- Replacement of front doors with inappropriate designs and finishes;
- Replacement of wooden sash windows with UPVC frames and different window designs;
- Removal of heritage mouldings and other details:
- Removal of chimney stacks and pots;
- Addition of aerials and satellite dishes; and
- Extensions and outbuildings of inappropriate design, scale and materials.



Changes to wall finishes, door and window openings and frames remove the heritage character and the rhythm of the terrace

Unused Buildings:

6.3.2 Unused buildings throughout the Conservation Area detract from the visual qualities of the heritage environment and discourage new investment in neighbouring buildings. Economic changes will be needed to assist and encourage re-use. Many shops have vacant floor space above ground floor and the lack of economic returns is resulting in poor maintenance and inappropriate repairs.



Longstanding vacant buildings can detract from the visual qualities of the heritage environment

Replacement Shop Frontages and Signage:

6.3.3. Replacement shop fronts and signage with inappropriate designs and materials have the most dramatic effect on the visual qualities of the Conservation Area. The eye level impact of the variety of bright colours of signs and the use of large areas of glazing is at odds with the traditional forms of the historic buildings and has led to a dilution of the original design and a loss of heritage character.



Inappropriate shopfront design and materials detracts from the visual qualities of the Conservation Area

Impact of Inappropriate Developments:

6.3.4 These can introduce visual forms that detract from the Victorian and Edwardian streetscapes. Some examples of new infill development in the Conservation Area have been of inappropriate design, materials and quality which do not integrate with their adjacent heritage buildings and townscapes.



Inappropriately styled development that does not integrate with adjoining buildings can negatively impact upon the heritage townscape

Extensions and Additions of Inappropriate Design, Scale and Materials:

6.3.5 These can have a significant detrimental impact on heritage townscapes. The introduction of new forms and building materials can change the appearance of an individual building and a terrace of houses.



Extensions and alterations at roof level change the line and rhythm of terrace skylines to the detriment of the host building and wider terrace

Traffic and Parking Congestion:

6.3.6 This creates visual and practical disruption for residents and visitors. The tight traditional Victorian and Edwardian street layouts were not designed for heavy vehicular use and the problems for parking cars in the dense, and often steep, residential areas result in significant problems for many householders.



Parking along traditional streets causes both visual and practical disruption for residents and visitors to the area.

7.0 MANAGEMENT PLAN

- 7.1 The Management Plan builds upon the positive features identified in the preceding sections of this document and seeks to address negative features which have been identified through public consultation to provide recommendations for improvement and change. A wider approach for the proactive management of the Mumbles Conservation Area is encouraged through partnership working between the Council, local residents and other stakeholder groups.
- 7.2 The following six key principles provide a basis for the policy and management recommendations identified in this document:

1: The historic environment is a shared resource.

Section 7.3 identifies policies and design guidance for the future of all buildings and places within the Conservation Area.

2: Everyone should be able to participate in sustaining the historic environment.

In addition to the guidance in section 6, see section 7.14 - Community Involvement.

3: Understanding the significance of places is vital.

Section 4 of this Conservation Area Appraisal identifies, describes and locates the character and appearance of different parts of the area.

4: Significant Places should be managed to sustain their values.

The role of this document is to identify the key issues and opportunities for management of the area.

5: Decisions about change must be reasonable, transparent and consistent.

The Management Plan makes recommendations and identifies key approaches to support the current Conservation Area planning procedures.

6: Documenting and learning from decisions is essential.

Section 7.13 – Monitoring Change lists methods to inform both the community and the authorities.

Conservation Area Development Policy & Design Principles

- 7.3 The application of policy and design guidance, both generic and local, with Conservation Area wide design advice and site specific recommendations, will need to be linked with the Local Development Plan and following public consultation and Council adoption/approval process it will constitute a material consideration in planning decisions with the same weight attached to SPG. The positive assets described in section one need protection, while the negative problems need to be resolved or limited.
- 7.3.1 The following issues are discussed below in sections 6, 7 and 8:
 - Policy guidance for existing and new development in the Conservation Area;
 - Management framework for the public realm:
 - Design guidance for selected sites and issues;
 - Conservation and planning control measures;
 - Community involvement; and an
 - Implementation programme.

Guidance for Reuse and Enhancement of Existing Buildings

7.4 The following notes highlight the primary considerations for development management or the maintenance or replacement of heritage components within the Conservation Area.

Approach to Repairs and Alterations

- 7.4.1 Design guidance should encourage residents / owners to repair original elements in preference to replacement.
- 7.4.2 Currently some minor alterations to unlisted buildings within the Conservation Area do not require planning permission and the results often compromise their historic interest and architectural integrity with an adverse impact on the historic townscape.
- 7.4.3 The proliferation of relatively minor building alterations, many of which do not require planning permission, is incrementally

eroding the character and appearance of the existing and proposed Conservation Area. Inappropriate modern alterations can adversely affect the subtlety, balance and proportions of building elevations and can also be physically damaging to the fabric of historic buildings.

7.4.4 Important original features threatened by such alterations include shop fronts, timber sash windows, doors and door cases, cast iron handrails, railings, rainwater goods, and chimney pots and stacks. It is important, therefore, that property owners and occupiers adopt the right approach to repairs and the replacement of these features.

7.4.5 In the first instance, regular maintenance should be carried out to prevent, or at least delay, the need for more significant repairs. Repairs should only be undertaken where considered necessary to slow down the process of decay without damaging the character of the building. In the vast majority of cases, a traditional approach to repair should be adopted, replacing decayed material on a like-for-like basis.

7.4.6 In certain circumstances, decay may be so advanced that the fabric is beyond repair and the replacement of the features may be necessary. Care should be taken to avoid the unnecessary loss of historic fabric.

For example, the discrete insertion of modern draft seals can greatly enhance the performance of casement and sash windows in respect of heat retention and ease of use.

7.4.7 Coordinated renovations and colour schemes can have significant impacts on the streetscene. Owner/occupiers should adopt a pragmatic approach when considering such painting schemes on the basis of the visual impact this can have on the character and appearance of the conservation area.



Coordinated renovations/painting schemes for a traditional terrace would have been improved with the retention of appropriate designs of fenestration and doors. The widespread use of uPVC is not the preferred option, but where uPVC requires less maintenance because of the impact of the sea air, it is important that appropriate traditional designs of windows/window bars are used with the necessary reveals.



This attractive sea front terrace of Victorian houses displays the concerns of gradual change: loss of chimney stacks/pots; replaced gable barge boards; removal of the arched top floor window openings; two inaccurately rebuilt two storey bays; changed window fenestration; door openings and doors have been replaced; and the pebble-dash wall finish does not respect the traditional design.

Article 4 Directions

7.5 There are a number of long established Article 4 Directions in the original Mumbles Conservation Area from 1977 which remove Householder Permitted Development (PD) Rights for the following:

- Dwelling alterations to footprint and roof;
- Addition of porches;
- Control over front walls >1m high and all other walls over 2m: and
- Control over new accesses to the highway.

These works therefore require planning consent in the 'original' Mumbles Conservation Area but do not apply to the enlarged areas of Mumbles Conservation Area.

7.5.1 A future separate project could be imposition of Article 4(2) Directions on selected unlisted buildings of character and local interest. This will require further reports to Planning Committee and further public and stakeholder consultation.



Good examples of sensitive residential renovations at Overland Road (above) and Mumbles Road (below).



Guidelines for External Repair and Alteration Work

7.6 The following guidelines are intended to advise the residents/owners within the Mumbles Conservation Area of the general approach to be taken when contemplating external repairs or alterations. Owners and occupiers should, however, always seek the more detailed and specific advice of the Council Development Management before carrying out works to their buildings.

7.6.1 The following examples provide some initial guidance:

Windows and doors

7.6.2 Existing windows and external doors should be retained and carefully repaired wherever possible. Mumbles In the Conservation Area most original windows on the older buildings are of a timber sliding-sash design. If replacement is unavoidable, new windows should be accurate replicas of the original design, in both pattern and detail. uPVC frames are only acceptable where they achieve these aims. Windows and doors should be painted and not stained. The size and proportions of the openings should not be altered or replaced and, importantly, reveals or setbacks should be retained to maintain the perceived 'depth' of the elevation.

Roofs

7.6.3 Pitched roofs are essential to maintain the traditional building forms. Welsh slates are the predominant material, though artificial slate of an appropriate colour could be acceptable. Appropriate materials are needed to match the requirements of each building. Concrete tiles are unacceptable on traditional buildings, as are rooflights on the front elevation which disrupt the heritage appearance. When possible, photo voltaic (PV) panels on roofs should be on rear elevations and their metal frames should always be the same colour as the roofing materials.

Chimneys and pots

7.6.4 Chimneys requiring repair should be reinstated or rebuilt accurately to the original height and profile, in materials to match the existing, which in most cases in Mumbles, is brick. Original clay pots should be replaced appropriately or reinstated where necessary.

Ironwork

7.6.5 Decorative ironwork, such as railings and balconies should be retained and carefully repaired or, if necessary, reinstated accurately to the original pattern and detail in a similar material, usually wrought or cast iron.

Shopfronts and signage

7.6.6 Traditional shopfronts should be retained and opportunities to reinstate heritage designs should be required whenever alterations are proposed. New or replacement shopfronts and their signage should display good proportions, well thought out detailing and quality materials. They should respect the period of the building but simplicity of design often produces more convincing results than excessive 'Victoriana'. Detailed drawings, particularly of joinery construction, should accompany applications for proposed new shop fronts.



Loss of heritage fenestration and window bars (above) alters the character of the building and creates a detrimental neighbour for adjacent historic buildings. Remedial works (below) seek to reinstate more appropriate fenestration pattern and style.




Guidance for New Development within Mumbles Conservation Area

7.7 It is important to note that the conservation area designation does not mean no change nor does this mean that only 'traditional' designs are acceptable, instead this brings a higher level of design quality to address the statutory 'preserve or enhance' test.

7.7.1 The starting point should be to understand the site and its context within the conservation area. It is important that new development is guided by sound principles of placemaking, as well as a sympathetic response to the historic context. All forms of new development within the Conservation Area should:

- preserve and reinforce the distinctive pattern of traditional development, including street patterns, open spaces and trees, plot boundaries & boundary treatments:
- have regard for existing building lines & the orientation of existing development;
- respond to the particular rhythm and articulation of the subdivision of the streetscape and individual buildings in terms of bays and openings that break up the façade;
- reinforce the distinctive character and grain of the particular character area through an informed understanding of its building forms and styles, features and materials. Pastiche forms of development and the superficial echoing of historic features in new buildings should be avoided;
- respect the scale and massing of surrounding buildings. It is essential that new development is not out of scale with existing buildings by way of its height, floor levels, size of windows and doors, overall massing and roof scape;
- maintain key views and vistas within, into and out of the Conservation Area; and
- where possible, minimise the visual impact of parked vehicles and the provision of parking areas on the streetscape and landscape setting of historic streets and buildings.

7.7.2 Where new development is proposed for areas that are adjacent to the Conservation Area, it will be equally important for care and consideration of the impact of the intended urban design and detailing.



Development that is appropriate within its setting. It is not attached to a traditional design, it introduces new design forms and materials that add to the seaside context, and it sits within the robust sea defences.

7.7.3 Where appropriate, all forms of new development should respect the principles listed above, with particular concern to:

- ensure new development continues the local scale, form and materials in order to reinforce the distinctive architectural character of the immediate context;
- consider the impact of new development on key views and vistas; and
- ensure that new street layouts and parking arrangements have a limited impact on the streetscape qualities of the locality. Sensitive layout, designs and landscaping are required to reduce the areas of tarmac and lines of parked cars;

7.7.4 Good quality, contemporary designs may be appropriate in the Conservation Area, but the concern must be to avoid incongruous and low grade development.

Management Framework for the Public Realm

- 7.8 The public realm has the potential to make a significant contribution to the appearance and use of the Conservation Area. By creating a high quality, attractive streetscape and improved open space, a better stage can be created for appreciating the attractive historic townscapes of Mumbles.
- 7.8.1 Old photographs of Mumbles show the simple uncluttered designs throughout the public realm. Present day use of these areas including the needs of vehicles and associated parking, pedestrian routes and the supporting street furniture and signage create new requirements where there are few traditional answers.
- 7.8.2 The treatment of the spaces between the buildings are critically important in the overall quality and character of the Conservation Area and need to follow sound principles of urban design and respect for the heritage qualities of the Conservation Area. Specific issues to be addressed include:
 - Context an appreciation of the local setting and identity of an area coupled with a sympathetic choice of materials and details to respond to, and reinforce, the local character of the place.
 - Creating spaces and places the degree of openness or enclosure of a space, together with its scale, form and massing, helps to give it a character and identity and reinforces issues of safety, security, comfort, variety and interest.
 - Encouraging activity active frontages help promote activity and vibrancy as well as providing overlooking and natural surveillance to a space or street.
 - Variety and interest like the buildings in a street scene, the public realm needs as much careful consideration of the balance of uniformity and variety, to create a range of opportunities and settings for a variety of users, amenities and social groups.

- 7.8.3 A simple palette of materials, planting and street furniture should be considered for the Conservation Area as a whole to limit any confusion of solutions.
- 7.8.4 Fundamental to the appearance of the Conservation Area are the stone boundary walls. These need to be protected and repaired where necessary using the correct local stone. The use of other materials should be limited to selected areas where a consistent material e.g. brick, railings or hedge, are appropriate in each location.
- 7.8.5 The most important public open spaces follow the seafront promenade are owned and managed by the Council. A comprehensive management plan is required to coordinate and maintain the designs, materials and planting of these key locations.
- 7.8.6 The Council, along with private consultancy, is working on a coastal protection scheme in the area between Knab Rock and the Dairy Car Park. This will be the subject to separate public consultation. The scheme aims to address the current condition of the sea wall and provide an improved standard of protection against the risks of flooding. lt will potentially provide opportunity for the widening of the promenade, improve accessibility to and along the foreshore and enhance the public realm to create a high quality, sustainable green and attractive waterfront. The scheme will require careful design to integrate the new defences with adjacent areas of existing public realm, areas of existing public open space and highways.
- 7.8.7 The steep wooded hillsides above the Conservation Area provide a valuable setting and boundary for the Conservation Area. The protection and management of these spaces is vital to ensure the long term setting for the village.

Specific Guidance

7.9 The following indicative list identifies a number of key projects requiring action within the Mumbles Conservation Area.

Tackling Unused Prominent Buildings

7.9.1 Encouraging investment to reuse the historic building stock must be seen as a priority. A number of key heritage buildings are at risk and others which are empty have a significant adverse impact on the historic townscape. Immediate action is needed to prevent the further deterioration of some buildings e.g. empty public houses on the seafront. Without viable uses it will be difficult to maintain these critical buildings.

Improving Shopfronts and Signage

7.9.2 The visual impact of inappropriate replacement and badly maintained shop frontages and signage detracts from the heritage environment. The quality of shopfronts is an important indicator of the prosperity of the area, and at present too many unsightly frames and signage detract from the qualities of the historic townscapes. All shop owners must be made aware that changes and/or replacements of elements of a shopfront within the Conservation Area will be likely to require planning permission.

7.9.3 The Shopfront & Commercial Frontage Design Guide SPG was adopted in January 2017 and provides specific guidance on such works. Owners should be aware that there are currently few permitted development opportunities with commercial properties. It will be important that all future changes to shopfronts and signage within the Conservation Area provide detailed planning applications.

Traffic and Parking Appraisal and Projects

7.9.4 Throughout the Conservation Area residents have difficulty parking their cars, shoppers struggle to find parking spaces and visitors to the seafront on busy days find a serious lack of opportunities to park. All three demands in this historic area, which was not designed for such vehicular use, overlap in

their search for spaces and increase the circulating traffic problems.

7.9.5 An appraisal of the traffic and parking needs in the Conservation Area is needed to identify projects to alleviate the current situation

Oystermouth Square Development

7.9.6 The existing parking and grassed area on the seafront side of the Mumbles Road and Newton Road junction has been identified for new mixed development which retains an area of open space to protect views from Newton Road to the sea. This site has a development development brief SPG dating from 2006 that needs to be updated in due course.

Oystermouth Castle Heritage Park

7.9.7 There is scope to improve management and interpretation of the landscape around Oystermouth Castle and its setting. This can build on past HLF funded schemes to improve access. This could include open spaces including Castle Acre to the north, woodlands, and historic remains such as the lime kilns beyond Castle Road.

Funding Support

7.9.8 There may be scope to explore funding initiatives for enhancement works, for example, for restoration/improvements to commercial units and frontages.

7.8.9 To encourage the protection and reuse of historic buildings that are either vacant or in poor condition, such as some seafront inns, grant funding opportunities need to be explored.

Local Listing in the Conservation Area

7.10 The purpose of Conservation Area designation is to provide added protection for the many heritage buildings which do not possess the individual characteristics suitable for full Statutory Listing.

7.10.1 This appraisal also provides the opportunity to provide additional recognition with a Local List of heritage structures and buildings having local historic or architectural value, group value, or visual interest as part of the setting of Listed buildings, though not on the Statutory List.



The Village Inn, 580 Mumbles Road



Mumbles Baptist Church, Newton Road

7.10.3 With the assistance of local representatives, there is scope to prepare a selection of properties that are considered worthy of additional protection by being included on a Local List of heritage buildings and structures.

7.10.4 The following examples have been identified for potential inclusion within the proposed Mumbles Conservation Area.



Castleton Walk Arcade, Newton Road



Bowls Pavilion, Mumbles Road



The George, Mumbles Road

Conservation Design Guidance

- 7.11 The following adopted SPG's are relevant:
- 7.11.1 Shopfront & Commercial frontage Design Guide SPG was adopted in January 2017. This document provides specific guidance on new shopfronts, access, signage and lighting, security and other features and considerations.
- 7.11.2 The Infill and Backland Design Guide SPG was adopted in 2014 (due to be updated) and provides design guidance for up to 10 dwellings in urban, suburban and rural locations that are within the settlement boundary.
- 7.11.3 The Design Guide for Householder Development SPG helps householders and representatives when preparing extensions applications for and other alterations to dwellings. This document has recently been updated to reflect changes to permitted development rights householders in Wales and needs to go back public and stakeholder the consultation to then be readopted as updated SPG.

Planning Control Measures

Article 4 Directions and Permitted Development

- 7.12 Article 4 Directions can be imposed by Local Planning Authorities to control certain alterations to dwellings that would otherwise be automatically 'permitted development' under the General Permitted Development Order (GPDO) 1995 and not requiring planning permission. This extra planning control is primarily used where the character of an area of acknowledged importance would be threatened.
- 7.12.1 For example, the replacement of windows, doors, roof coverings etc. can come under planning control, the object being to prevent works that are considered to be damaging or inappropriate to the historic fabric or features of the buildings and historic townscapes.

- 7.12.2 The current Conservation Area is covered by an Article 4 Direction which was introduced in 1977 and based on the Town & Country Planning Act 1971 and the Town & Country General Development Order 1977. The Directions in the original Conservation Area relate to the following:
- Dwelling alterations to footprint and roof;
- Addition of porches;
- Control over front walls more than 1m high and other walls over 2m; and
- Control over new accesses to the highway.
- 7.12.3 These controls relate to the original Conservation Area and do not apply to the enlarged areas of the Mumbles Conservation Area.
- 7.12.4 A future separate project could be imposition of Article 4(2) Directions on selected unlisted buildings of character and local interest. This will require further reports to Planning committee and further public and stakeholder consultation. Withdrawing Permitted Development Rights will only affect any new changes to properties with the key aim of protecting the overall appearance of each traditional building and terrace.
- 7.12.5 The classes of currently permitted residential development which could be covered by the Article 4 (2) Direction include:
- Enlargement, improvement or other alteration to the public face of a building;
- Design and materials utilised for walls, windows, doors and rain water goods;
- Addition or material alteration to the shape, volume or materials of the roof;
- Erection, construction, improvement or alteration of a gate, fence, wall or other means of enclosure;
- Cladding of any part of the exterior with artificial stone, timber, plastic or tiles;
- Rendering or painting of the exterior masonry/brickwork of the building;
- Installation, alteration or replacement of a satellite antenna, etc.
- 7.12.6 The implementation of a potential Article 4(2) Direction for residential properties within the proposed Conservation Area

provides increased protection especially where there is the threat from small scale unsympathetic works. The removal of permitted development rights as outlined above is a separate process to the conservation area review and will require further consultation and reports to the Council.

7.12.7 Owners of commercial properties should be aware that almost any changes to their buildings requires a planning application – this includes windows, doors, roofs, wall finishes, aerials, shopfronts and signage.

Mechanisms for Monitoring Change

7.13 A review of the Conservation Area Character Appraisal and Management Plan will be required to encompass development changes and any new priorities and proposals.

7.13.1 A key tool to monitor changes could include a new dated photographic survey of the Conservation Area. Regular updates supported by development management information will identify most development changes.

7.13.2 Further historic research of the Conservation Area will be beneficial. The use of historic maps, drawings, paintings or engravings and old photographs can be used to inform the accurate restoration of heritage properties and townscapes.

Community Involvement

7.14 An ongoing programme to raise awareness of the Conservation Area and its significance should continue as part of the potential regeneration strategy. It is essential that views are sought from both those who live, work and visit the area, and from the local and national organisations that have a responsibility towards the well-being of the village. This allows the Management Plan to consider all conservation issues which effect future management and prosperity. Consultations were therefore undertaken as part of the production of this document.

Community Consultation and Engagement

7.14.1 The development of this Conservation Area Character Appraisal and Management Plan will have been assisted by a local consultation process including advice from local representatives, responses to a local exhibition and public meetings. Continuing community review and involvement will be managed by Swansea Council to provide the basis for review and pro-active promotion of the conservation aims and other heritage initiatives within the Conservation Area.

7.14.2 There is scope to further engage the community in caring for the local built environment through voluntary projects. Projects can be developed by local people in partnership with the Council and could work in unison with Mumbles Community Council and other stakeholders.

Conservation Education and Training

7.14.3 An associated element of the management plan will be to incorporate local education and training measures where possible, as they will be necessary to sustain a conservation based approach to the long-term management of the area.

7.14.4 The Management Plan proposes:

- Appropriate training and development for the Council's Conservation, Planning and Regeneration staff; and
- Distribution of the leaflet, 'living/ working in a conservation area' to explain the implementation of the revised boundary and introduction of Article 4(2).

Action Plan Summary

7.15 The following actions have been identified in this document for early implementation to further the awareness and achievements of conservation in the Mumbles Conservation Area. Further definition of these priorities will be needed by Council officers, local representatives, other stakeholders and public consultation to prepare a programme for implementation:

Planning Policy & Strategy:

- The adoption of the Mumbles Conservation Area Character Appraisal and Management Plan following public consultation:
- Ensure guidance in this document is linked to and consistent with the emerging Local Development Plan policies for Mumbles; and
- Preparation of a programme for those responsible for monitoring change.

Community involvement:

- Identify a Conservation Area Advisory Committee;
- Training and Development of Conservation, Planning and Regeneration Staff;
- Promotion of a 'Living/ working in a Conservation Area' leaflet; and
- Local availability of the Conservation Area Character Appraisal and Management Plan documents.

Planning Measures:

- Preparation of Local List of heritage properties to inform emerging Local Development Plan; and
- Review and consultation on introduction of Article 4(2) Direction limiting permitted development throughout the expanded Conservation Area boundary.

Appendix 1: Community Consultation

- A1. The initial draft of the Conservation Area Character Appraisal and Management Plan was undertaken in 2013, the aim being to provide an up-to-date assessment of the character and issues affecting the designated Mumbles Conservation Area.
- A2. In April 2018 the draft Mumbles Conservation Area Character Appraisal and Management Plan was presented to Development Management and Control Committee. Members resolved to endorse the draft document to be issued for public and stakeholder consultation.
- A3. The draft Mumbles Conservation Area Character Appraisal and Management Plan was subject to a 6 week consultation exercise which ran from the 14th May 2018 until the 25th June 2018 and was extended by a further 4 weeks to the 20th July 2018 to allow extra time to comment.
- A4. The following consultation methods were used to engage the community and stakeholders with the review of Mumbles Conservation Area:
- A Press Release was issued and featured within the South Wales Evening Post on the 19th May 2018.
- Bilingual notification emails highlighting the consultation on the draft document were sent to local ward councillors as well as specific consultation bodies, planning agents.
- Bilingual letters explaining the consultation process and how to view documents and make representations were sent to all households and commercial properties in the expanded conservation area (+1000 properties). This included a web link to the online bilingual information for comment.
- A dedicated webpage was established to explain the consultation process and allow electronic documents to be downloaded in pdf format. The webpage included the facility to complete and submit an online comment form.

- Over 20 bilingual posters were displayed in the local area
- Paper copies of the bilingual draft documents were placed on deposit in Mumbles Library and Swansea Central Library.
- Social media notifications during the 6 week consultation process.
- Council officers held consultation events at Mumbles Farmer's Market on 9th June 2018 and Ostreme Hall on 12th June 2018 followed by evening walking tour.
- Council officers met with local traders and Mumbles Community Council on 3rd July 2018 to discuss the Conservation Area review process.

A5. This initial period of consultation resulted in comments from circa 90 respondents at the Mumbles Farmers Market event, a further 60 respondents commented at the drop in session at the Ostreme Centre plus 30 stakeholders also commented via post/email. The breakdown of representations received along with the Authority's response is available on the council public website.



A6. A further 6 week period of consultation was undertaken from the 24th January 2020 until the 9th March 2020. The additional consultation was undertaken as a result of the strong support from respondents of the initial consultation exercise for the 'Northern Seafront Approach' area to be included within the expanded Conservation Area boundary. This focused consultation included letters to

the properties within the 'Northern Seafront Approach' area and a drop in session at Oystermouth Library on the 27th February 2020.

A7. Following this additional consultation on the inclusion of the Northern Seafront Approach an additional 11 individual respondents provided comments via the comment form or by letter. A further 20 individuals expressed their views at the public event at the drop in session at Oystermouth Library. The breakdown of representations received along with the Authority's response is available on the council public website.

A8. The final version of the Mumbles Conservation Area Character Appraisal and Management Plan includes all the proposed changes to the guidance following the public and stakeholder consultation exercise.

Boundary Amendment

A9. A key action set out in the Management Plan is the proposal to review the Conservation Area boundary and forms part of the public and stakeholder consultation. Following analysis of the areas around the Conservation Area, it is considered that the following areas have a character and quality equal to the existing conservation area and are therefore proposed for addition:

- Oystermouth Castle Area
- Newton Road commercial Area
- The residential terraces Area
- Mumbles Road including Oystermouth Square and the 'Northern Seafront Approach'.

A10. In addition to the above, it is proposed to remove a small area from the Conservation Area comprising modern development that does not contribute to the special character on Western Close, at the top of Thistleboon Road from the Conservation Area.

A11. The full extent of the areas added to the Conservation Area is shown on page 17.

Representations received

A12. The majority of comments received during consultation were supportive of the character areas identified, as well as the Management Plan. The main comments and responses are summarised below.

A13. A significant amount of respondents advocated the further expansion of the Conservation Area boundary to encompass the 'Northern Seafront Approach' area along Mumbles Road (no's 422-488), hence the public additional and stakeholder re-consultation undertaken in 2020. The proposal seeks to expand the Conservation Area boundary to take in 'adjoining areas of similar architectural / townscape character or quality'. It is considered that this section of terraced housing located on the approach to Mumbles from Swansea is worthy of inclusion within the expanded boundary on the basis that it is of a similar architectural / townscape character, provides a logical 'squaring' off of boundary and encompasses some historical development which pre-dates 1877.

A14. A number of respondents suggested that the boundary be extended further north to include the western section of Overland Road, Langland Villas and properties located on Langland corner. However, whilst these areas contain some buildings of character and historic interest, it is considered that these areas do not warrant inclusion as they are largely modern development and disjointevolution ed from the of Mumbles Conservation Area which is characterised largely by a seafront, fishing village and grid-like pattern of development, rather than the looser pattern of development found in these areas which is more akin to the adjoining Langland Conservation Area.

A15. Additionally, a number of respondents questioned why areas such as Mumbles Pier, Mumbles Headland and Underhill Park are not proposed to be within the expanded boundary. However each of these areas is protected in its own right, being either listed, designated Nature Reserve or protected by parks and recreation land planning policy.

A16. There was significant interest in what protection could be afforded commercial units located on Newton Road in terms of potential restoration/enhancement works, and whether any form of grant funding would be available to assist such works. The attractive townscape along Newton Road is acknowledged in the document and the boundary is to be extended to encompass this area and provide additional protection. All applications for works in the area, including to shopfronts, will need to meet the 'preserve or enhance' test.

A.17 In terms of potential funding initiatives, some comments have been provided which suggest that there may be scope for owner/occupiers to explore restoration / enhancement works to commercial units in the area. Worthy to note is the funding Mumbles Community Council has recently provided towards improving the decorative condition of the retail premises along Newton Road which aligns with the aspirations of the Management Plan which provides guidance on improving shopfronts and signage.

A18. Several respondents focused on the unsympathetic alterations to residential dwellings, for example replacement UPVC windows, removal of bay windows and inappropriate dormer window extensions. The document identifies key negative issues and acknowledges that the proliferation of minor building alterations can incrementally erode the character and appearance of an area. Whilst it is not possible to 'turn back the clock', it is important that property owners and occupiers adopt a sensitive approach to repairs, extensions and alterations. There is a need to raise awareness of this issue and inform householders of the importance of 'street character' and the contribution that individual residences make to that. A 'Living in your Conservation Area' leaflet has been produced by the council which briefly sets out the effects of living in a conservation area to local people (in a positive way). Notwithstanding this, the Conservation Area designation does not stop change but it does require greater scrutiny of new designs.

A19. As a further project there may be scope to impose Article 4(2) Directions on key unlisted properties to remove Permitted

Development Rights and bring minor alterations under planning controls.

A20. The current status and redevelopment of the tennis courts alongside the Tivoli also got raised by a number of respondents. Important to note is that the tennis courts are located within the existing conservation area boundary and any potential development of the site would be assessed against the 'preserve or enhance' test.

A21. A number of respondents also focused on public realm improvements needed in the specifically work to pavements, maintenance of street furniture along the promenade and the need for additional places to sit and rest in the area. The Management Framework notes that public realm has a significant contribution to the appearance and use of the area. A streetscape strategy could include shared surface improvements, de-cluttering of pedestrian space, with the focus being the pedestrian primary environment and the space in front of commercial units. Specifically in this seafront location, the Council, along with private consultancy, is working on a coastal protection scheme in the area between Knab Rock and the Dairy Car Park (subject to separate public consultation). The scheme aims to address the current condition of the sea wall and provide an improved standard of protection against the risks of flooding. It will potentially provide the opportunity for the widening of the promenade, improve accessibility of the foreshore and enhance the public realm to create a high quality, sustainable green, and attractive waterfront. The scheme will require careful design to integrate the new defences with adjacent areas of existing public realm, areas of existing public open space and highways.

A22. A full detailed list of comments made and the consideration of these comments and the recommended action can be found on the council public website.

For more information of the Mumbles Conservation Area please contact:

designswansea@swansea.gov.uk

